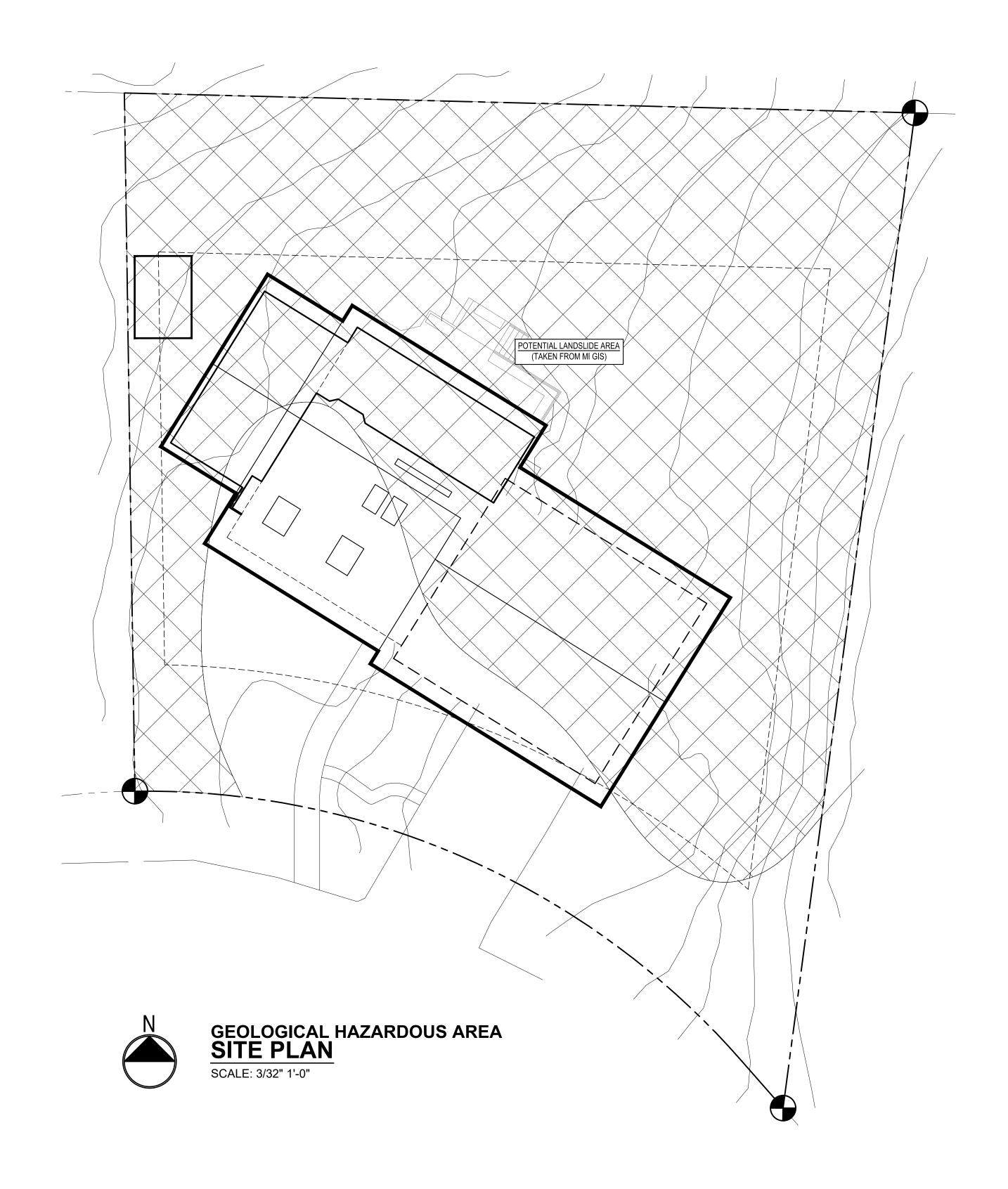


IMPERVIOUS SURFACE PLAN

SCALE: 1/8" 1'-0"



SCALE: IF SHEET IS LESS THAN 24" x 36", IT IS A REDUCED PRINT, REDUCE SCALE ACCORDINGLY

DRAWN BY:

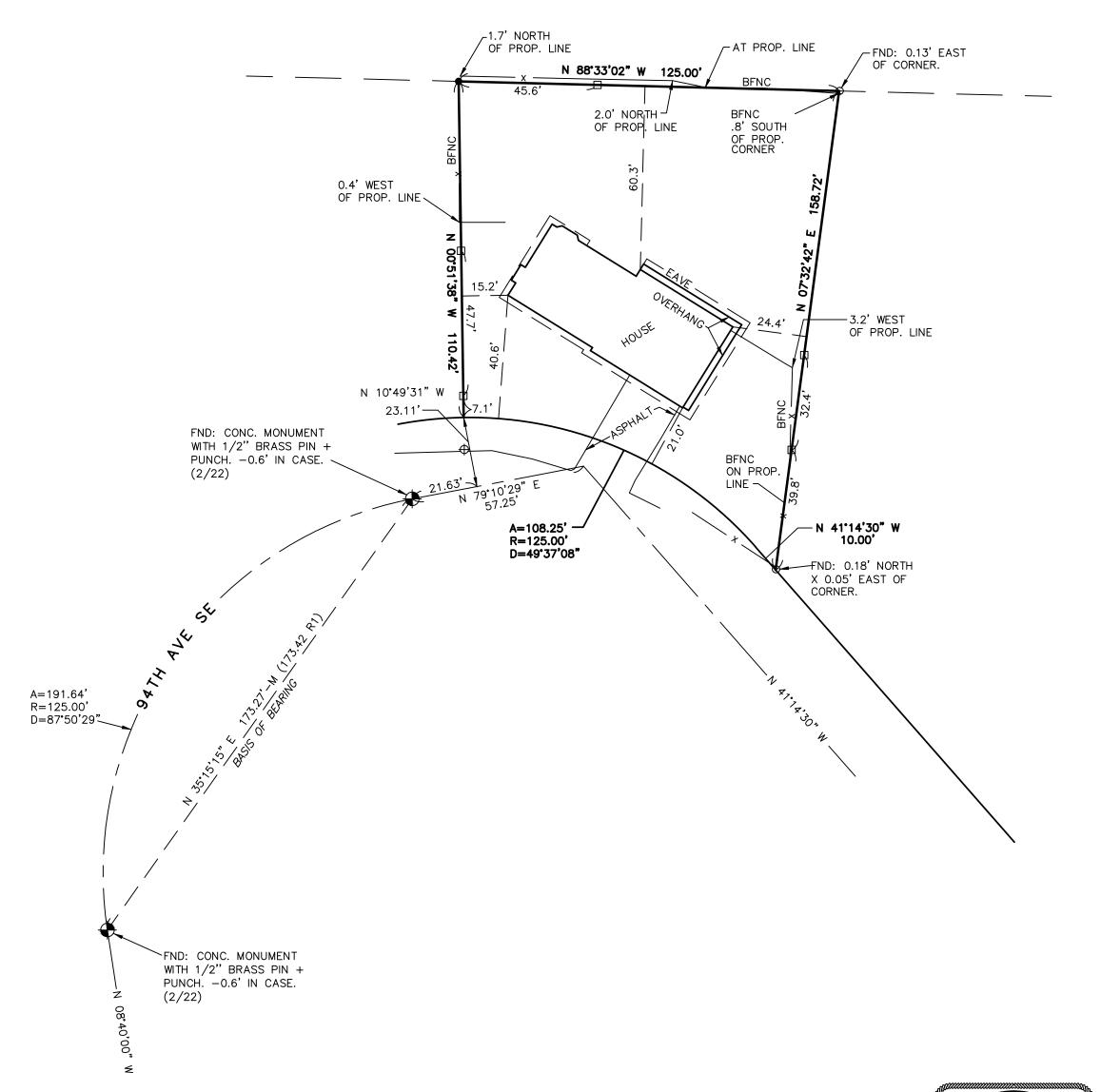
CHECKED BY:

4/12/2023

 \supset \bigcirc

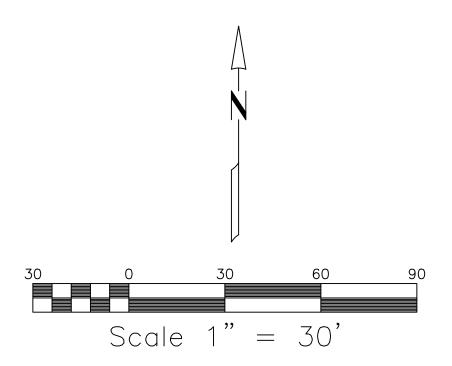
KNOTZ REMODEL

NET IMPERVIOUS SURFA GEOLOGICAL HARZARD





4/20/2022



MERIDIAN

PLAT OF TIMBERLAND NO. 7

BASIS OF BEARING

AS SHOWN

LEGEND

- SET 1/2" X 24" REBAR WITH 1 3/4" PLASTIC CAP STAMPED "TYEE LS 29276"
- SET HUB ON LINE
- FOUND MAGNETIC NAIL WITH WASHER "PACE ENG." 10.55'
- SOUTH X 0.02' OF COMPUTED CORNER.
- O FOUND 1/2" REBAR + CAP "GEO.-D LS 15025
- (R) REFERENCE DISTANCE
- (M) MEASURED DISTANCE
- BFNC BOARD FENCE

EQUIPMENT & PROCEDURES

A 5" ELECTRONIC TOTAL STATION WAS USED FOR THIS FIELD TRAVERSE SURVEY. ACCURACY MEETS OR EXCEEDS W.A.C. 332-130-090.

REFERENCES

1. THE PLAT OF TIMBERLAND NO. 7, AS RECORDED IN VOLUME 73 OF PLATS, PAGES 90-91, RECORDS OF KING COUNTY, WASHINGTON.

LEGAL DESCRIPTION

PER STATUTORY WARRANTY DEED, RECORDING NO. 20170531000280, RECORDS OF KING COUNTY, WASHINGTON.

LOT 3, BLOCK 3, TIMBERLAND NO. 7, ACCORDING TO THE PLAT THEREOF RECORDED IN VOLUME 73 OF PLATS, PAGES 90 AND 91, IN KING COUNTY, WASHINGTON.

SITUATE IN THE COUNTY OF KING, STATE OF WASHINGTON.

PARCEL NUMBER 8651200190

SW1/4, SE1/4, SEC. 19, T. 24 N., R. 5 E., W.M. MERCER ISLAND, WASHINGTON



Tyee Surveyors PROFESSIONAL LAND SURVEYORS

17544 MIDVALE AVE N, STE 107. SHORELINE WA. 98133 206.525.3660

SCALE: 1"=30'
DATE: 4/15/22

DRAWN BY: RG
CHECK BY: TG


HADRIAN KNOTZ

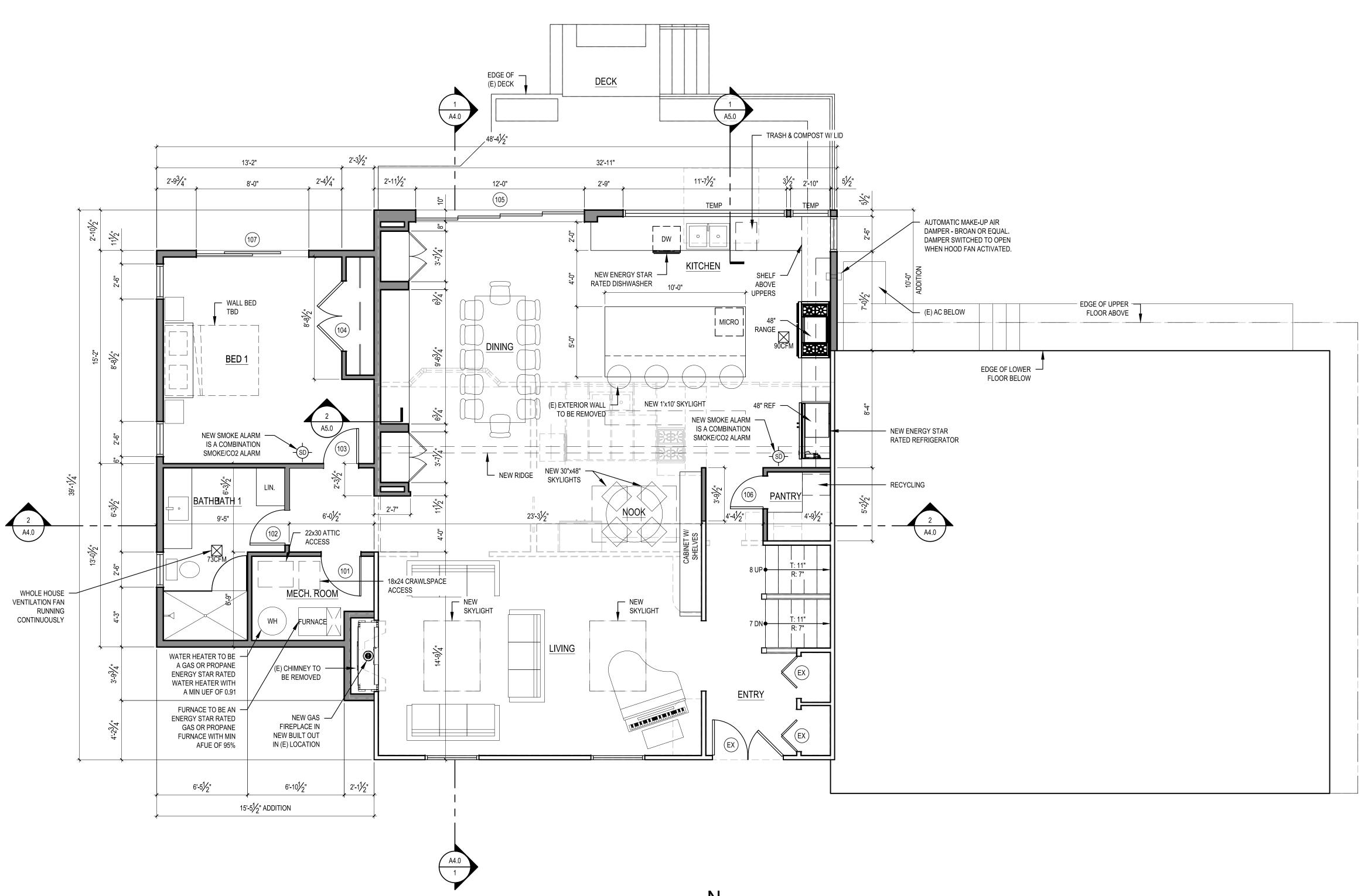
6020 94TH AVE SE MERCER ISLAND, WASHINGTON 98040

SITE PLAN

DRAWING NUMBER 22021

SW1/4, SE1/4, SEC. 19, T. 24 N., R. 5 E., W.M.





MAIN FLOOR PLAN
SCALE: 1/4" = 1'-0"

 \subseteq \equiv \mathcal{S} All Rights Reserved © 2021 6020 94TH AVE SE MERCER ISLAND, WA KNOTZ REMODEL 4/12/2023 DRAWN BY: CHECKED BY:

SCALE: IF SHEET IS LESS THAN 24" x 36", IT IS A REDUCED PRINT, REDUCE SCALE ACCORDINGLY

PERMIT SET 4/12/2023



N.T.S. (SEE STRUCTURAL SHEETS FOR SHEARWALLS.

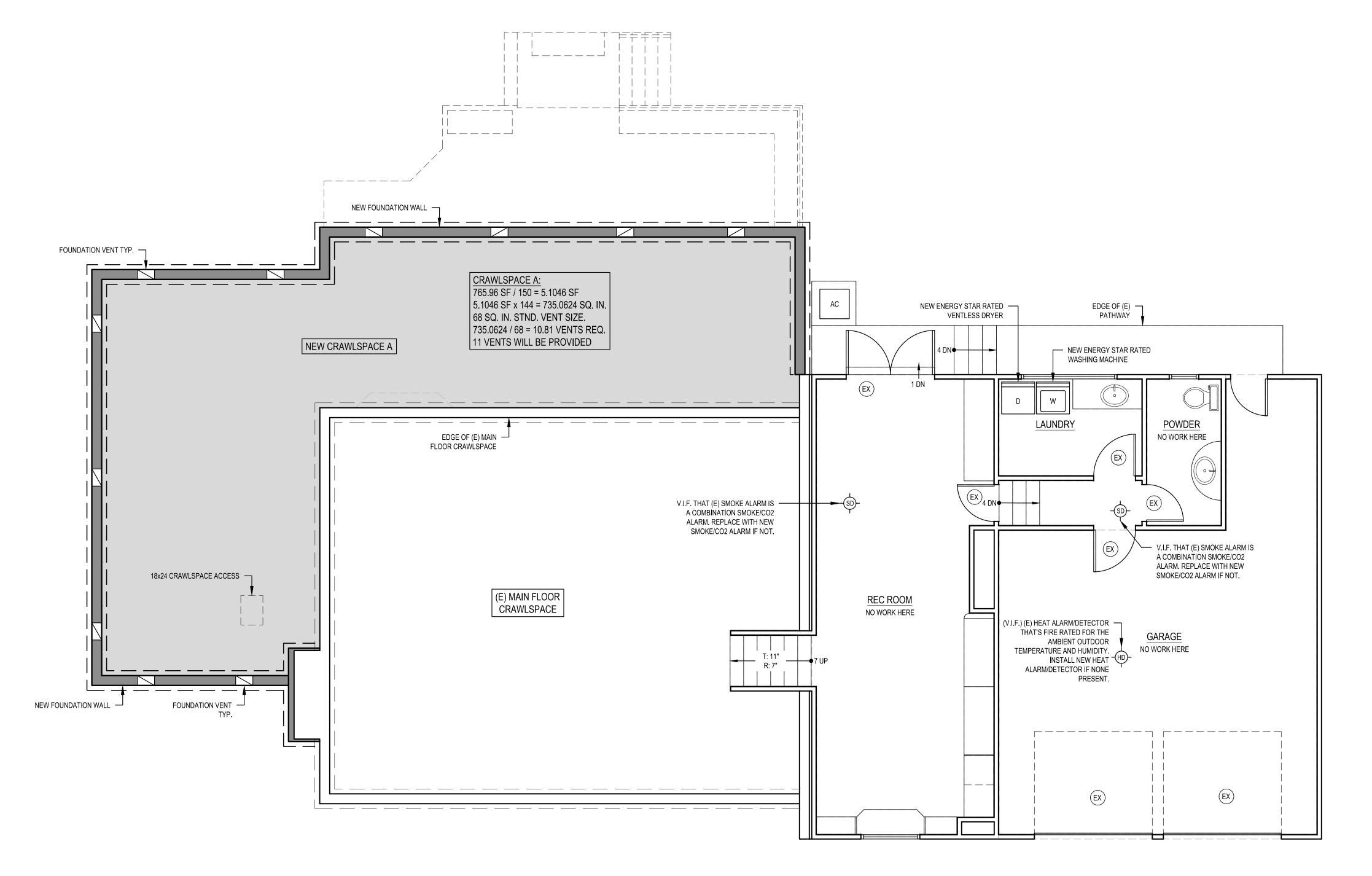
TYPICAL EXTERIOR WALL
EXTERIOR WALL FINISH o/ (2) LAYERS 60# BLDG. PAPER o/ 1/2" CDX PLYWOOD o/ 2x6 WOOD

STUDS AT 16" O.C. w/ 1/2" GYPSUM WALLBOARD AT INTERIOR. PROVIDE R-21 BATT INSULATION EXCEPT AROUND GARAGE.

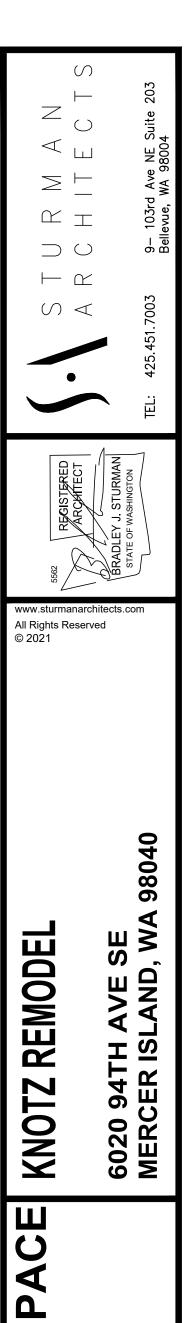
U.N.O. ALL INTERIOR WALL SHALL BE 2x4 WOOD STUDS @ 16" O.C. w/ 1/2" GYPSUM WALLBOARD EACH SIDE.

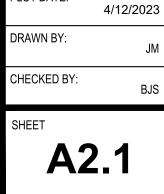
2" AIRSPACE, 2x4 P.T. WOOD STUDS @ 16" O.C. w/ 1/2" GYPSUM WALLBOARD AT INTERIOR. PROVIDE R-21 BATT

5/8" THK GWB, TYPE 'X' O/ 2X6 WD STUDS @ 16" O.C. PANELS NAILED 7" O.C.-1 7/8" CEM CTD NAILS- JOINTS EXP OR FIN - PERIM CAULKED- UL DES U305 & U314- JOINTS



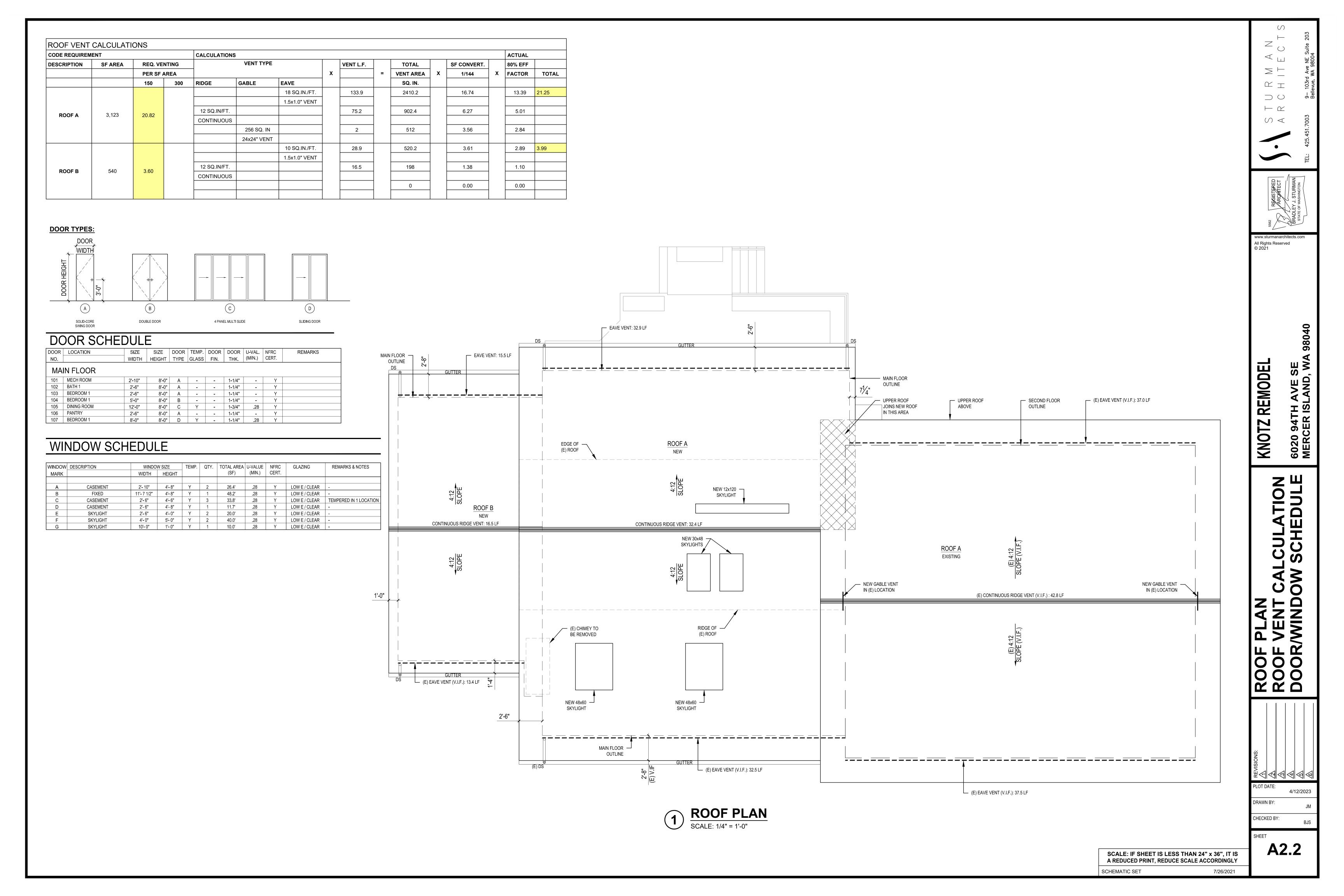


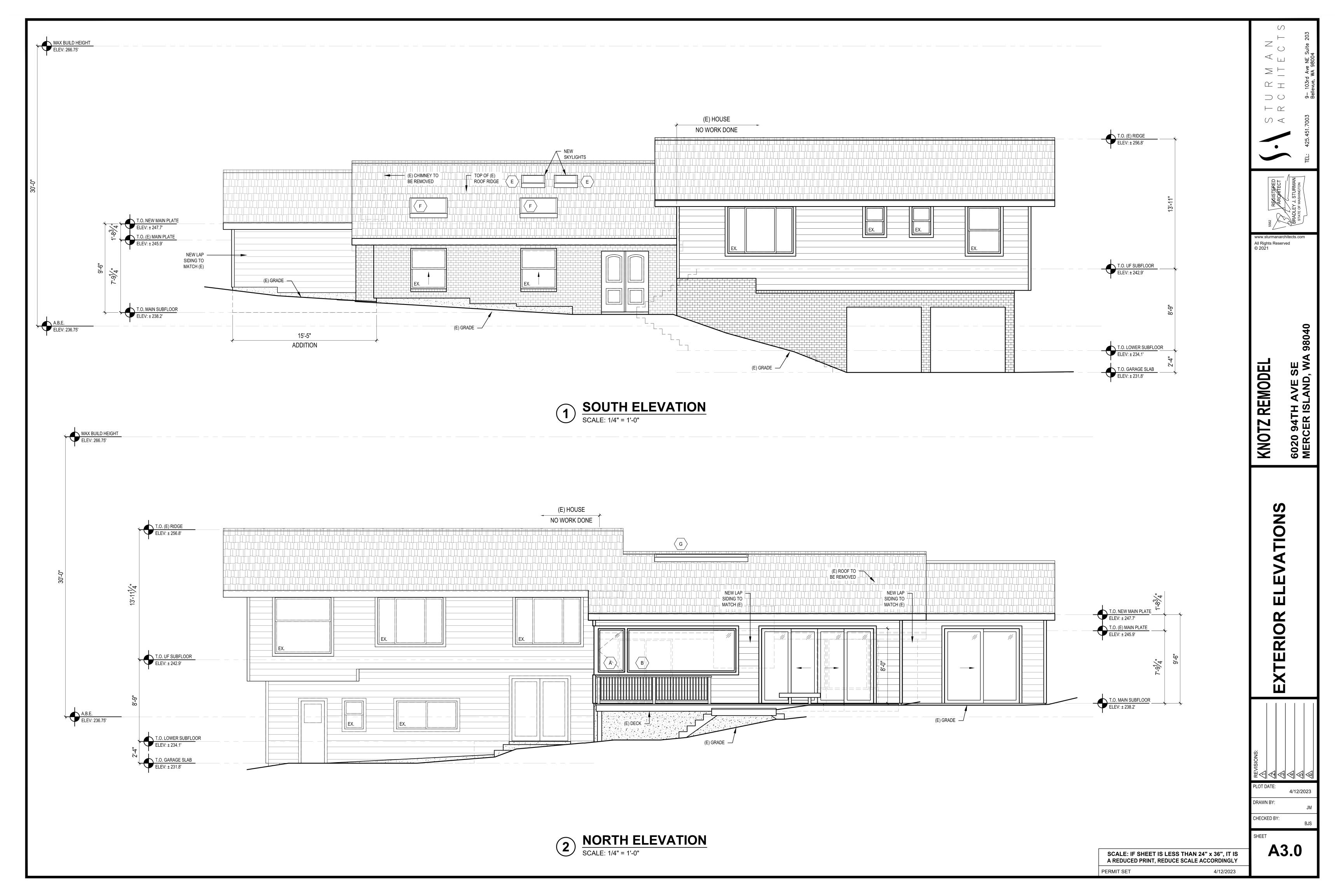


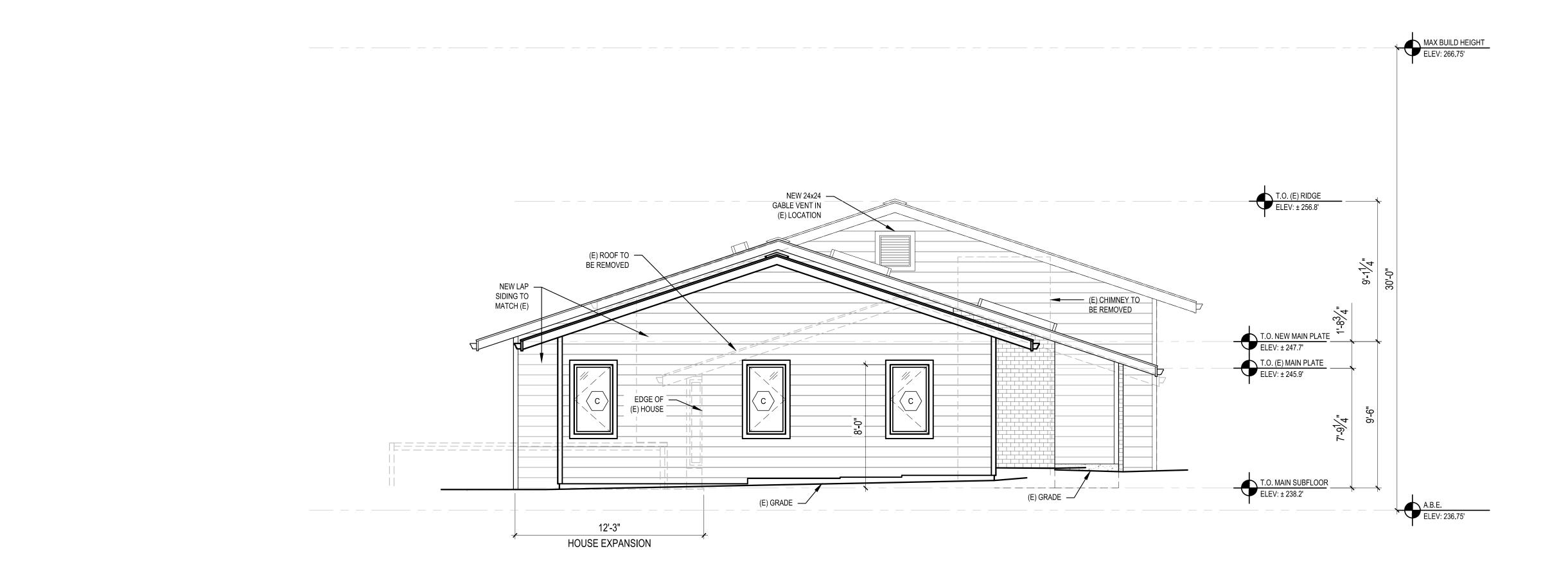


SCALE: IF SHEET IS LESS THAN 24" x 36", IT IS A REDUCED PRINT, REDUCE SCALE ACCORDINGLY

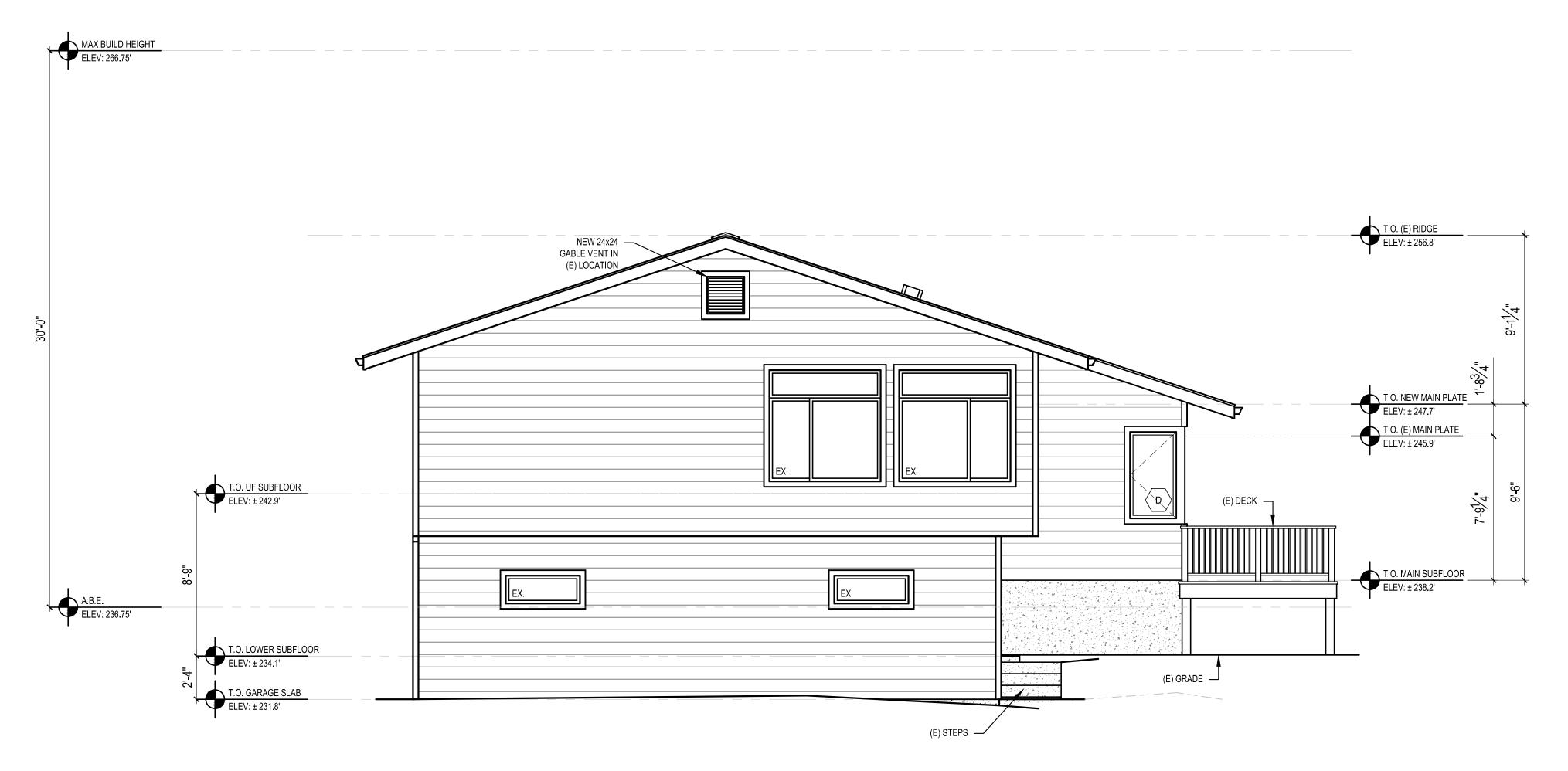
4/12/2023







3 WEST ELEVATION SCALE: 1/4" = 1'-0"



4 EAST ELEVATION
SCALE: 1/4" = 1'-0"

SCALE: IF SHEET IS LESS THAN 24" x 36", IT IS A REDUCED PRINT, REDUCE SCALE ACCORDINGLY

PERMIT SET 4/12/2023

ELEVATIONS
6020 94TH AVE SE
MERCER ISLAND, WA 98040

DRAWN BY:

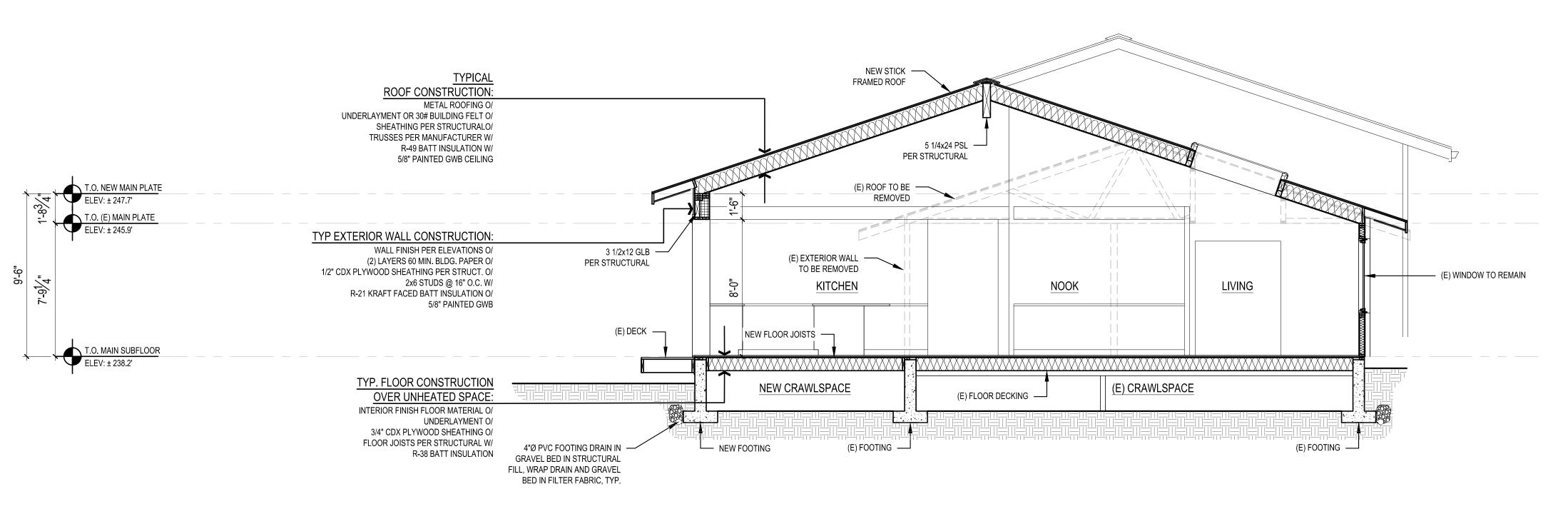
CHECKED BY:

4/12/2023

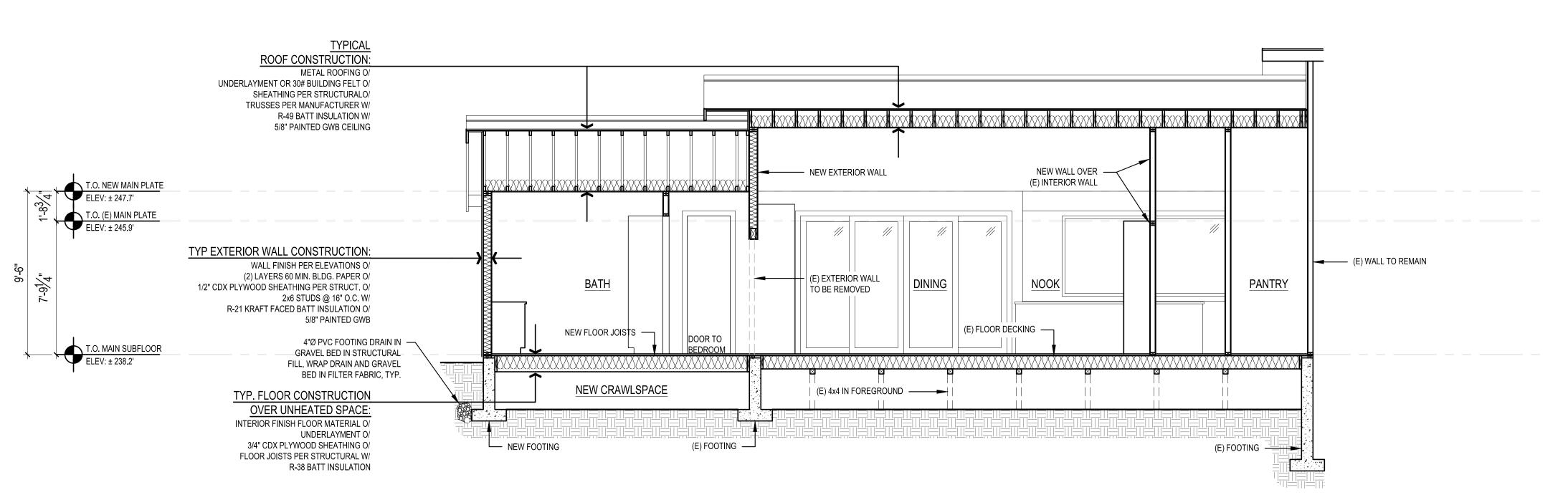
 \subseteq \equiv

 \supset \bigcirc

 \bigcirc



1) BUILDING SECTION SCALE: 1/4" = 1'-0"



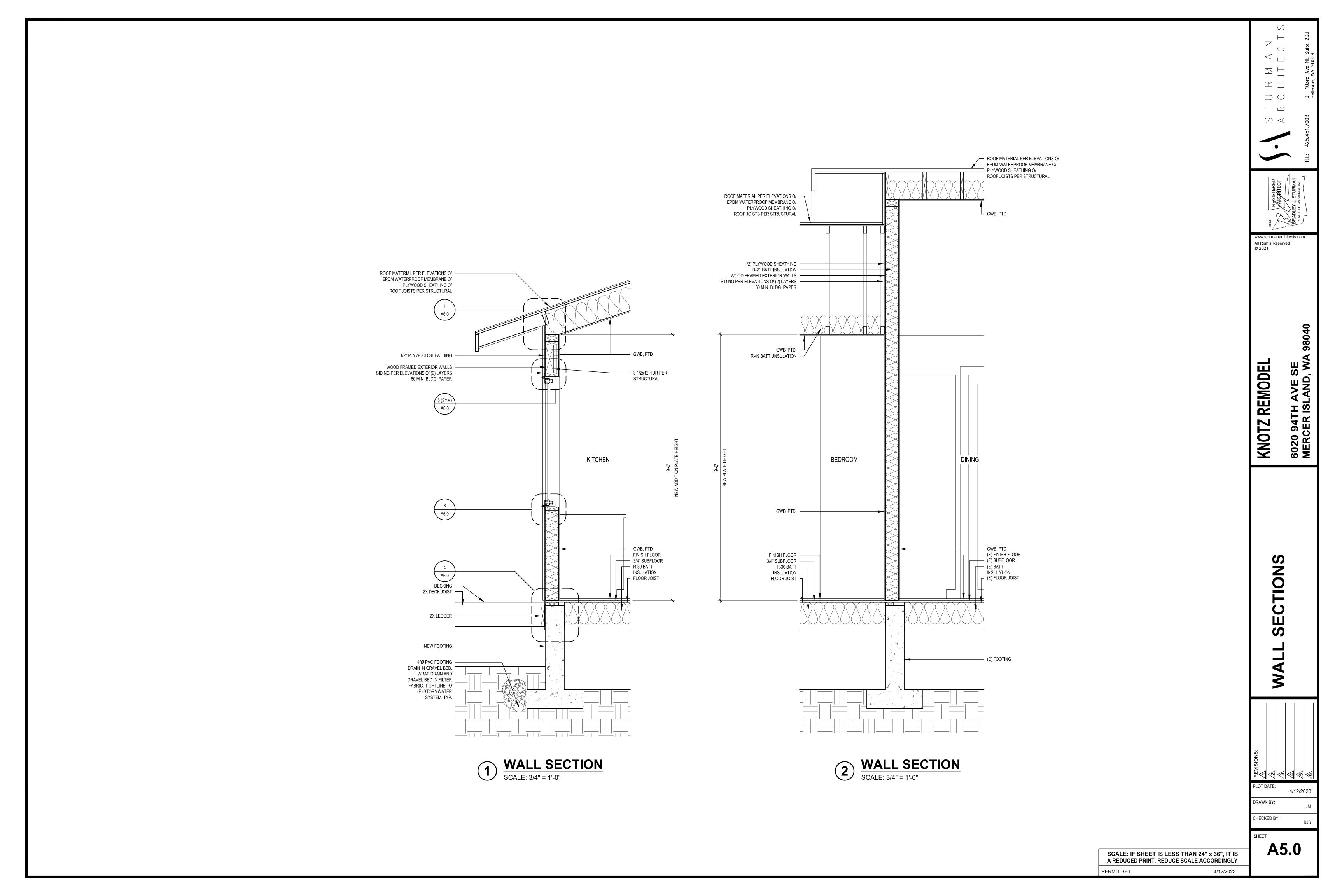
2 BUILDING SECTION
SCALE: 1/4" = 1'-0"

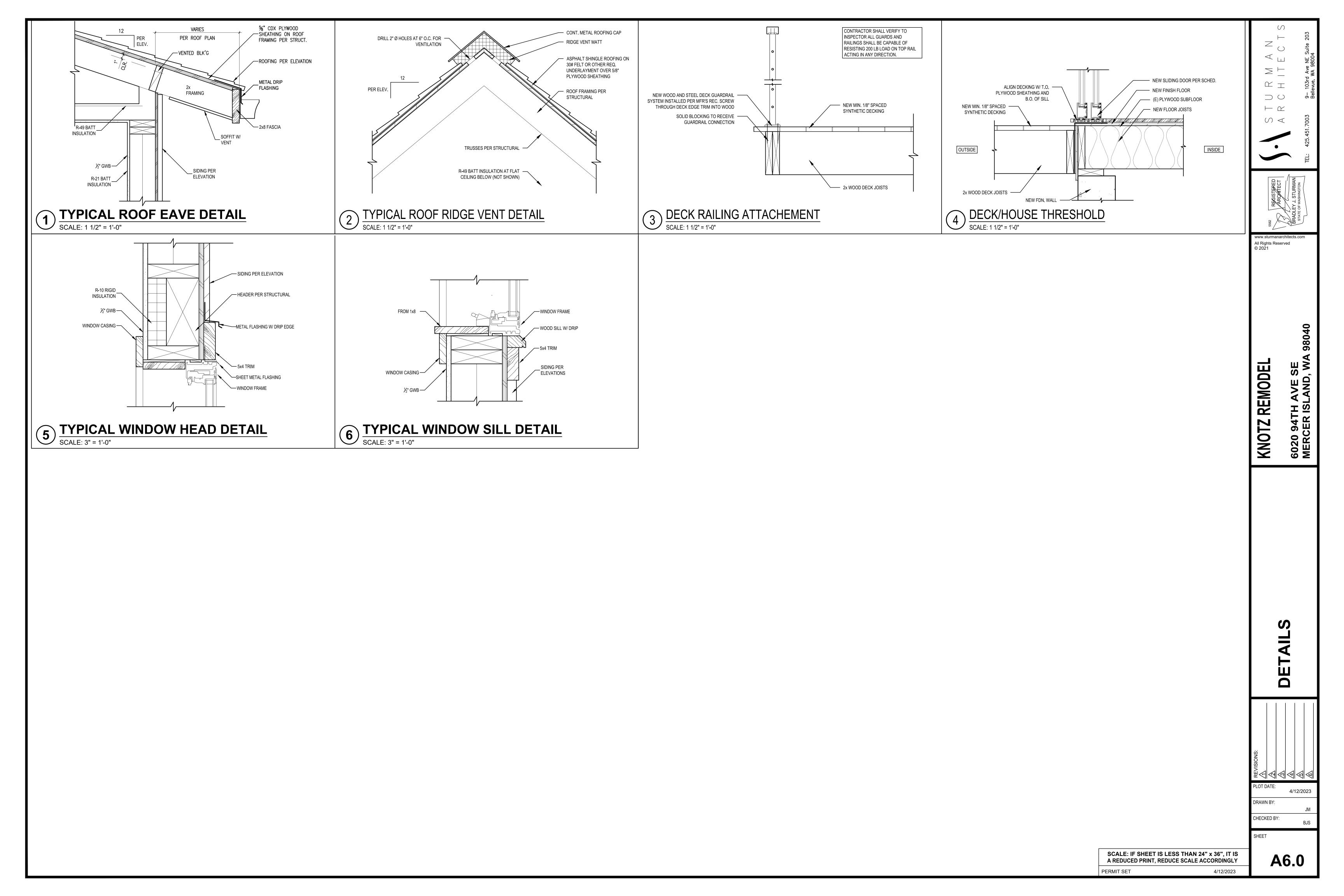
All Rights Reserved © 2021 6020 94TH AVE SE MERCER ISLAND, WA KNOTZ REMODEL BUIL 4/12/2023 DRAWN BY: CHECKED BY:

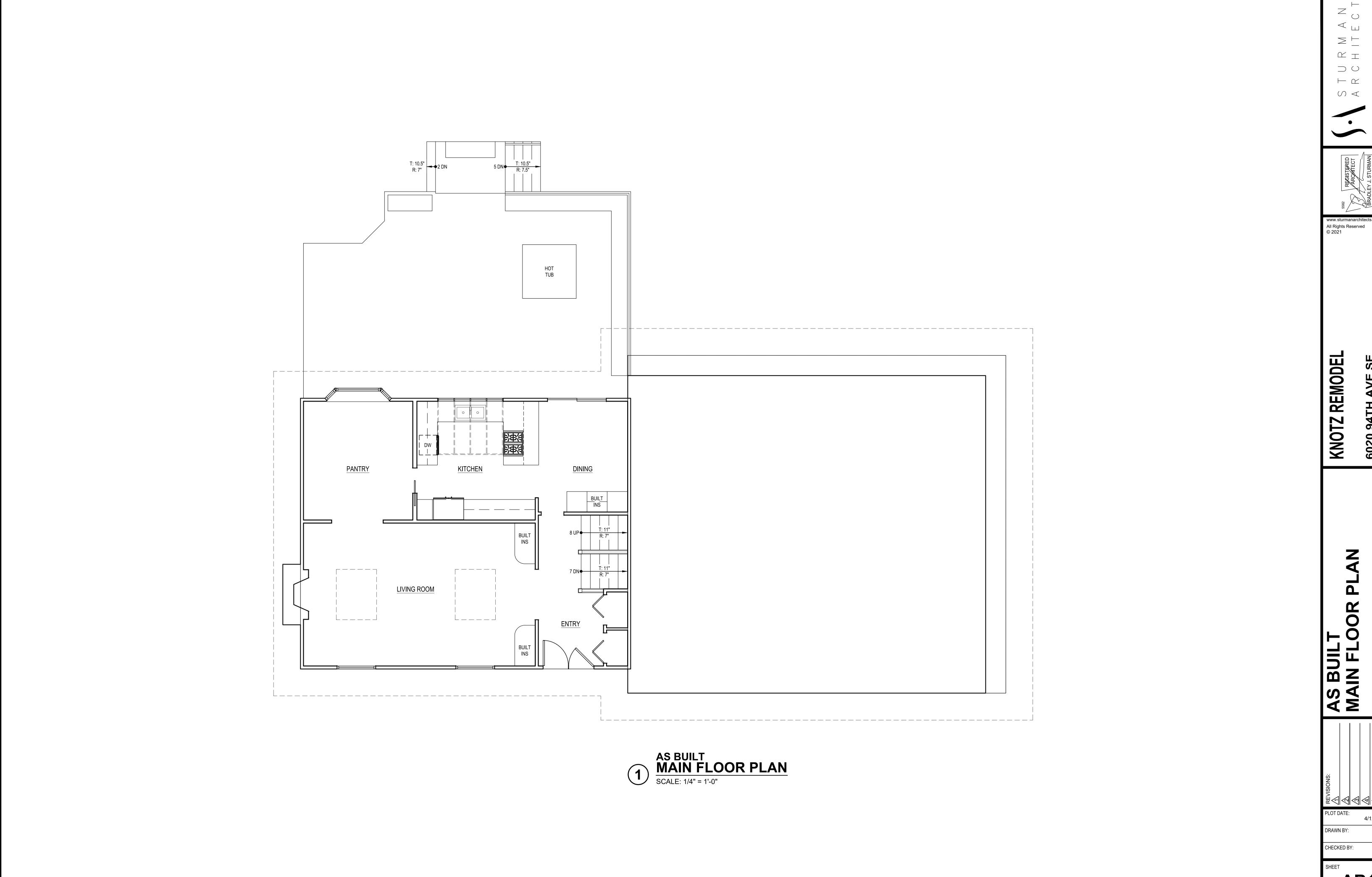
SCALE: IF SHEET IS LESS THAN 24" x 36", IT IS A REDUCED PRINT, REDUCE SCALE ACCORDINGLY

4/12/2023

PERMIT SET



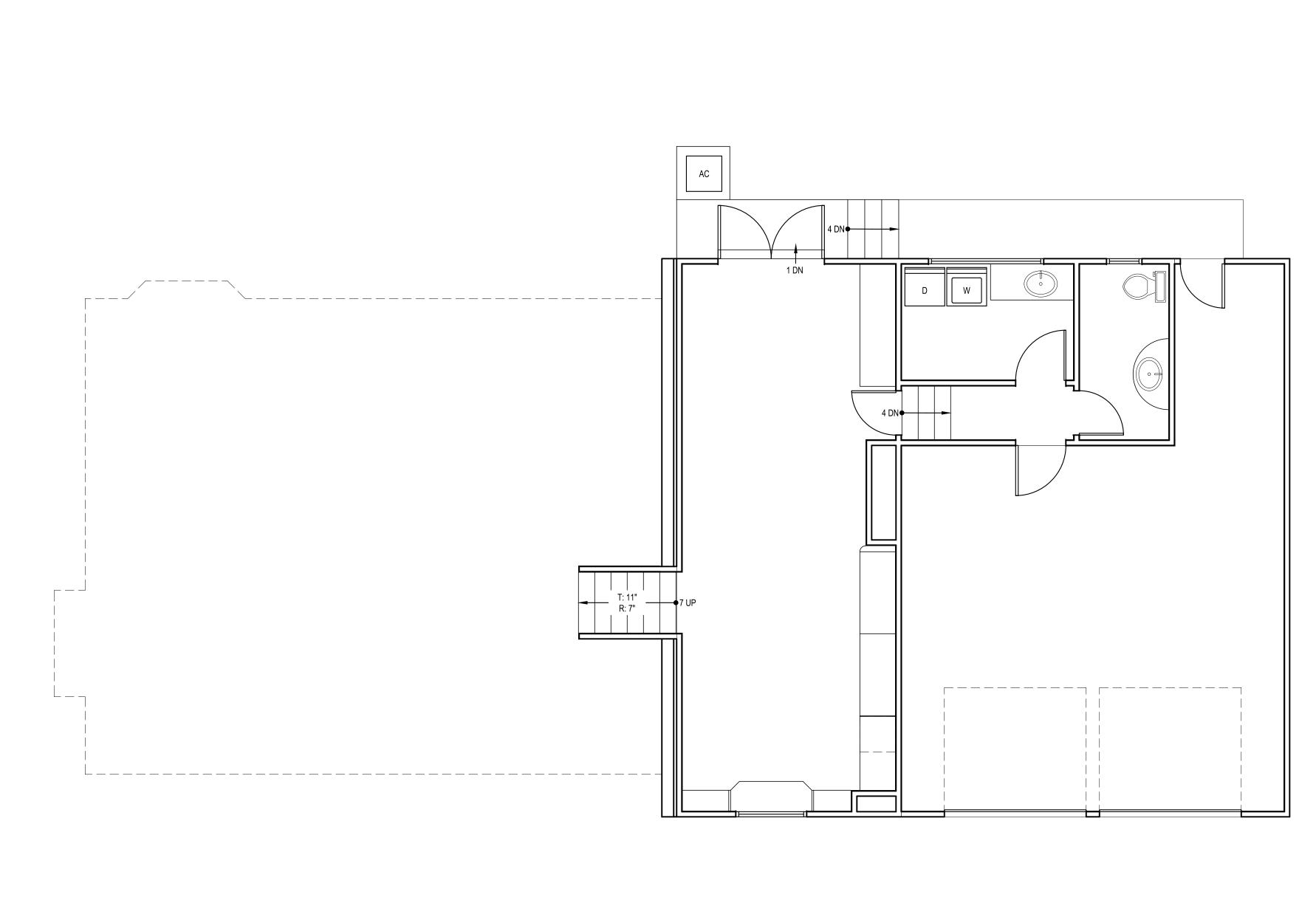




4/12/2023

SCALE: IF SHEET IS LESS THAN 24" x 36", IT IS A REDUCED PRINT, REDUCE SCALE ACCORDINGLY 4/12/2023

AB1



1 AS BUILT LOWER FLOOR PLAN SCALE: 1/4" = 1'-0"

 \cong \equiv \supset \bigcirc

6020 94TH AVE SE MERCER ISLAND, WA 98040 KNOTZ REMODEL

CHECKED BY:

AB2

SCALE: IF SHEET IS LESS THAN 24" x 36", IT IS A REDUCED PRINT, REDUCE SCALE ACCORDINGLY